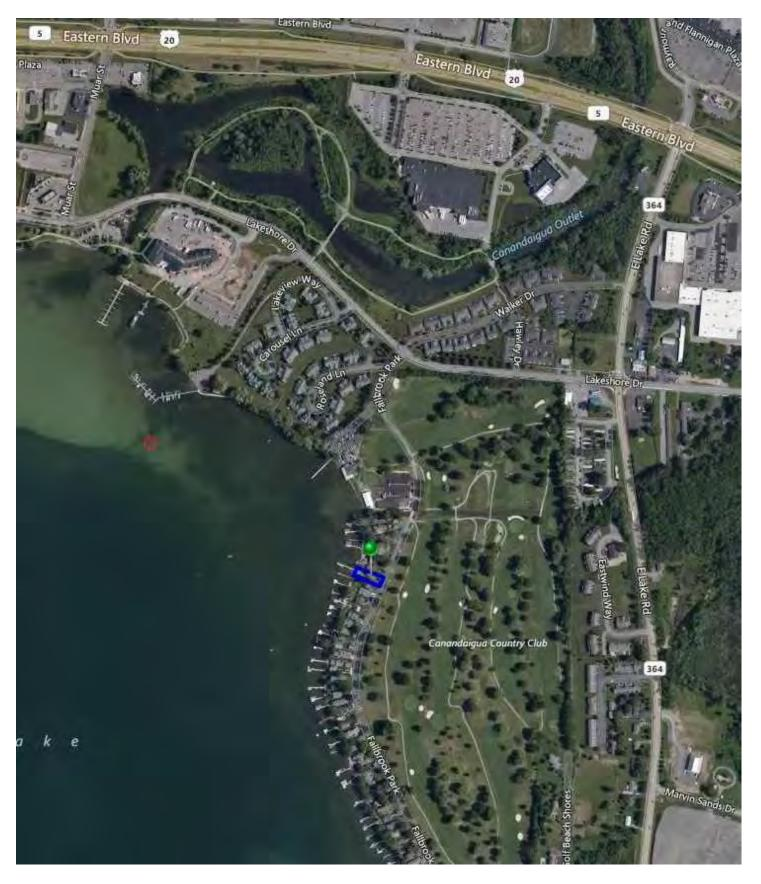
ONE STAGE(PRELIMINARY/FINAL) SITE PLAN SET FOR QUEHL-VESTAL RESIDENCE 3312 FALLBROOK PARK

TOWN OF CANANDAIGUA ONTARIO COUNTY -- STATE OF NEW YORK





AERIAL LOCUS NOT TO SCALE

GENERAL NOTES

8. ELEVATIONS REFERENCE NAVD88 DATUM.

PRIOR TO CONSTRUCTION. THE CONTRACTOR SHALL PROTECT AND MAINTAIN ALL EXISTING UTILITY SERVICES THROUGHOUT CONSTRUCTION. CONTACT U.F.P.O. AT 1-800-962-7962 AT LEAST 72 HOURS

3. THIS UPLAND PORTION OF THE SITE DOES NOT FALL WITHIN ANY FEMA SPECIAL FLOOD HAZARD ZONES, THE LAKE FRONTAGE IS LOCATED IN ZONE AE, PER C.P. #3605980020C MAP REVISED MARCH

4. NO CHANGES ARE TO BE MADE TO THIS DESIGN WITHOUT PRIOR APPROVAL OF THE DESIGN

5. ALL IMPROVEMENTS SHALL BE IN ACCORDANCE WITH THE MOST RECENT STANDARDS AND SPECIFICATIONS OF THE TOWN OF CANANDAIGUA AND THE APPROPRIATE WATER/SEWER AGENCIES,

6. THE CONTRACTOR SHALL LOCATE, MARK, SAFEGUARD AND PRESERVE ALL SURVEY CONTROL MONUMENTS AND RIGHT-OF-WAY MONUMENTS IN THE AREAS OF CONSTRUCTION. 7. PROPOSED LIGHTING TO BE COORDINATED WITH THE LANDSCAPE ARCHITECT AND OWNER. LIGHTING SHALL BE DARK SKY COMPLIANT (PER CHAPTER 220, SECTION 77).

SHEET INDEX:

COVER SHEET

EXISTING CONDITIONS PLAN

SITE PREPARATION & EROSION CONTROL PLAN SITE LAYOUT AND UTILITY PLAN

SITE AND UTILITY DETAILS

LANDSCAPE PLAN

ZONING CHART

ZONING DISTRICT: RESIDENTIAL LAKE DISTRICT (RLD

ZONING DISTRICT: RESIDEN	THAL LAKE DISTRICT (RLD	')	
	REQUIRED	EXISTING	PROVIDED
MIN LOT AREA (AREA TO ROW)	20,000 SF	8,145 SF*	8,145 SF*
MIN LOT WIDTH	125'	54.31'*	54.31'*
MIN FRONT YARD SETBACK	50'	5.7'*	23.32'**
MIN SIDE YARD SETBACK	8'	0.4'*	3.0'**
MIN REAR YARD SETBACK	30'	72.39'	52.33'
MAX BUILDING HEIGHT	25 FT	<25 FT	24.75 FT
MAX BUILDING COVERAGE	25%	32.9%*	32.4%**
MAX LOT COVERAGE	40%	58.7%*	52.4%**
SITE DISTURBANCE		8,520 SF	

* PRE-EXISTING NON-CONFORMING

Total Coverage.....

Total Site Area....

Building Coverage.....32.9%

Total Lot Coverage......58.7%

Patio/Pool. . 1,910.0 Break Wall.. .. 100.0

> Building Coverage..... Total Coverage... Total Site Area.... Building Coverage.....32.4% Total Lot Coverage......52.4%

ONE STAGE SITE PLAN APPROVAL

PLANNING BOARD CHAIRPERSON DATE

TOWN ENGINEER DATE

TOWN HIGHWAY & WATER SUPERINTENDENT

NO BUILDING PERMIT MAY BE ISSUED UNTIL FINAL SITE PLAN APPROVAL HAS BEEN GRANTED AND THE FINAL SITE PLAN SIGNED BY THE PLANNING BOARD CHAIRPERSON.

FOR PERMITTING ONLY



PER SECTION 7209 OF ARTICLE 145 OF THE NEW YORK STATE EDUCATION LAW IT IS A VIOLATION FOR ANY PERSON TO ALTER ANY DOCUMENT THAT BEARS THE SEAL OF A PROFESSIONAL ENGINEER, UNLESS THE PERSON IS ACTING UNDER THE DIRECTION OF A LICENSED PROFESSIONAL ENGINEER. IF A DOCUMENT BEARING THE SEAL OF AN ENGINEER IS ALTERED, THE ALTERING ENGINEER SHALL AFFIX TO THE DOCUMENT THEIR SEAL AND THE NOTATION "ALTERED BY" FOLLOWED BY THEIR SIGNATURE AND THE DATE OF SUCH ALTERATION, AND A



er		Revisions		
EW	NO.	Date	Description	Ву
15/19	1	4/17/2020	PRC COMMENT	EVJ
OX R	2	6/3/2020	OWNER REVISION	EVJ
勒"*				
W W				
8 3				
E				

Site Plan Drawings Prepared For:

RICHARD QUEHL & KELLI VESTAL

3312 Fallbrook Park

Town of Canandaigua County of Ontario State of New York File# 20047 Scale: AS NOTED T.m. # 98.11-1-6.00 Date: 04/08/2020 Sheet:

– 5120 Laura Lane **–** Canandaigua New York, 14424 www.veneziasurvey.com

— (585)396-3267 — Fax. No. (585) 396-0131 —

E-mail erin@veneziasurvey.com

TOWN OF CANANDAIGUA STANDARD NOTES ALL IMPROVEMENTS SHALL BE IN ACCORDANCE WITH THE MOST RECENT STANDARDS AND SPECIFICATIONS OF THE TOWN OF CANANDAIGUA AND THE APPROPRIATE WATER / SEWER AGENCIES, UNLESS OTHERWISE NOTED. LATEST NYSDEC GENERAL PERMIT AND TO THE TOWN REQUIREMENTS REGARDING MAINTENANCE AND CONTROL OF STORMWATER QUALITY AND QUANTITY. ENGINEER. THE TOWN MS4 SWPPP ACCEPTANCE FORM IS TO BE SIGNED AND INSERTED INTO THE PROJECT SWPPP PRIOR TO CONSTRUCTION THE OWNER IS RESPONSIBLE FOR IMPLEMENTING THE REQUIRED SWPPP, INCLUDING FILING OF THE "NOTICE OF INTENT" (NOI). A COPY OF THE NYSDEC ACKNOWLEDGEMENT LETTER IS TO BE PROVIDED TO THE TOWN DEVELOPMENT OFFICE AND TOWN ENGINEER PRIOR TO CONSTRUCTION. IN A MARKED AND ACCESSIBLE LOCATION.

- A COPY OF THE PROJECT SWPPP IS TO BE PROVIDED TO THE TOWN DEVELOPMENT OFFICE, TOWN ENGINEER AND A COPY IS TO REMAIN ON SITE DURING CONSTRUCTION AT ALL TIMES ANY MODIFICATIONS OR DEVIATIONS FROM THE APPROVED PLANS, CONSTRUCTION SEQUENCE. AND/OR SWPPP INCLUDING IMPLEMENTATION OF EROSION CONTROL MEASURES AND STORMWATER MANAGEMENT AREAS SHALL BE APPROVED BY THE TOWN OF CANANDAIGUA AND DOCUMENTED WITHIN THE PROJECT SWPPP.
- THE OWNER IS REQUIRED TO PROVIDE DAILY ON-SITE OBSERVATION BY A LICENSED PROFESSIONAL OR A CERTIFIED PROFESSIONAL IN EROSION AND SEDIMENT CONTROL (CPESC). ALL SWPPP INSPECTIONS ARE TO BE IN A FORM ACCEPTABLE BY THE TOWN OF CANANDAIGUA AND FORWARDED TO THE OWNER, THE TOWN CEO, TOWN ENGINEER, AND A COPY PLACED WITHIN THE ON-SITE PROJECT SWPPP. THE OWNER IS RESPONSIBLE FOR PROVIDING ON-SITE SWPPP INSPECTIONS BY A LICENSED
- PROFESSIONAL OR A CERTIFIED PROFESSIONAL IN EROSION AND SEDIMENT CONTROL (CPESC) DURING CONSTRUCTION ONCE PER WEEK (EVERY 7 DAYS) IF UNDER 5 ACRES OF DISTURBANCE AND TWICE PER WEEK (EVERY 7 DAYS) IF 5 ACRES OR MORE WITH RECEIPT OF A 5-ACRE WAIVER FROM THE TOWN OF CANANDAIGUA (MS4). DEVELOPMENT IN THE CANANDAIGUA LAKE WATERSHED DISTURBING MORE THAN 5 ACRES AT
- ONE TIME IS REQUIRED TO COORDINATE THE REGULAR SWPPP OBSERVATIONS REQUIRED BY THE LATEST GENERAL PERMIT WITH THE CANANDAIGUA LAKE WATERSHED INSPECTOR, THE WATERSHED PROGRAM MANAGER, AND THE TOWN CODE ENFORCEMENT OFFICER. CONSTRUCTION SEQUENCE: ALL PLANS ARE TO BE PROVIDED WITH A DETAILED
- CONSTRUCTION SEQUENCE. THE CONTRACTOR SHALL COMPLETE CONSTRUCTION AND INSTALL EROSION CONTROL MEASURES IN ACCORDANCE WITH THE APPROVED CONSTRUCTION SEQUENCE UNLESS SPECIFIED OTHERWISE ON THE APPROVED DESIGN PLANS OR AT THE PRE-CONSTRUCTION MEETING.
- DUST SHALL CONTROL DURING CONSTRUCTION BY THE CONTRACTOR TO MINIMIZE EFFECT ON THE ADJACENT PROPERTIES. THE CONTRACTOR SHALL IMPLEMENT DUST CONTROL MEASURES AS NEEDED AND OR AS DIRECTED BY THE TOWN OF CANANDAIGUA.
- THE OWNERS CONTRACTOR SHALL BE RESPONSIBLE FOR THE ESTABLISHMENT, MAINTENANCE, CLEANING, REPAIR, AND REPLACEMENT OF EROSION CONTROL MEASURES DURING SITE CONSTRUCTION AND UNTIL THE SITE IS FULLY STABILIZED, INSPECTED BY THE TOWN OF CANANDAIGUA, AND ISSUANCE OF THE NOTICE OF TERMINATION (NOT) HAS BEEN PROVIDED
- TO NYSDEC 13. ROOF LEADERS SHOULD BE CONNECTED TO STORM SEWERS WHERE POSSIBLE UNLESS OTHERWISE SPECIFIED ON THE APPROVED PLANS AND WITHIN THE PROJECT SWPPP.
- 14. NO SITE PREPARATION SHALL COMMENCE UNTIL A VISUAL INSPECTION BY THE TOWN OF CANANDAIGUA CONFIRMS THE INSTALLATION OF PERIMETER SEDIMENT CONTROLS AND THE STABILIZED CONSTRUCTION ENTRANCE. 15. UPON COMPLETION OF CONSTRUCTION AND ESTABLISHMENT OF VEGETATION, THE
- STORMWATER MANAGEMENT FACILITY SHALL BE CLEANED OF ACCUMULATED SILT. 6. ALL SITE STABILIZATION IS TO BE IN ACCORDANCE WITH THE LATEST VERSIONS OF THE NYSDEC STANDARDS AND SPECIFICATIONS FOR EROSION AND SEDIMENT CONTROL AND THE
- NYSDEC GENERAL PERMIT REQUIREMENTS (WHERE APPLICABLE). ADDITIONAL TEMPORARY AND PERMANENT SEEDING AND SITE STABILIZATION REQUIREMENTS: A. ALL DISTURBED AREAS INCLUDING TOPSOIL STOCKPILES AND STORMWATER MANAGEMENT FACILITIES ARE TO BE STABILIZED WITHIN SEVEN (7) DAYS AFTER
 - B. TEMPORARY SEEDING OF DISTURBED AREAS SHALL BE PROVIDED AS FOLLOWS: THE SURFACE TWO INCHES OF SOIL SHOULD BE LOOSENED BY DISKING RAKING
 - OR BACK-BLADING WITH A BULLDOZER • FERTILIZE WITH 300 LBS PER ACRE OR 7 LBS PER 1000 SQUARE FEET • NO PHOSPHORUS SHALL BE USED UNLESS SOIL TESTING HAS BEEN COMPLETED AND TESTED BY HORTICULTURE TESTING LAB AND THE SOIL TESTS SPECIFICALLY INDICATE A PHOSPHORUS DEFICIENCY THAT IS HARMFUL OR WILL PREVENT NEW LAWNS AND PLANTINGS FROM ESTABLISHING PROPERLY. . IF SOIL TESTS INDICATE A PHOSPHORUS DEFICIENCY THAT WILL IMPACT PLANT AND LAWN ESTABLISHMENT, PHOSPHORUS SHALL BE APPLIED AT THE MINIMUM RECOMMENDED LEVEL PRESCRIBED IN THE SOIL TEST FOLLOWING ALL NYSDEC
 - THE FOLLOWING SEED MIX SHALL BE USED:

SPRING/SUMMER/EARLY FALL	LBS/ACRE	LBS/1,000 SQ. ACRE
ANNUAL RYE GRASS PERENNIAL RYEGRASS	30 30	0.7 0.7
<u>LATE FALL/EARLY WINTER</u> CEREAL RYE	100	2.5

- SEED SHOULD HAVE A GERMINATION RATE OF AT LEAST 85% AND MINIMAL
- C. DISTURBED AREAS SHALL BE STABILIZED USING PERMANENT LAWN SEED MIX UPON COMPLETION OF GRADING AND CONSTRUCTION:

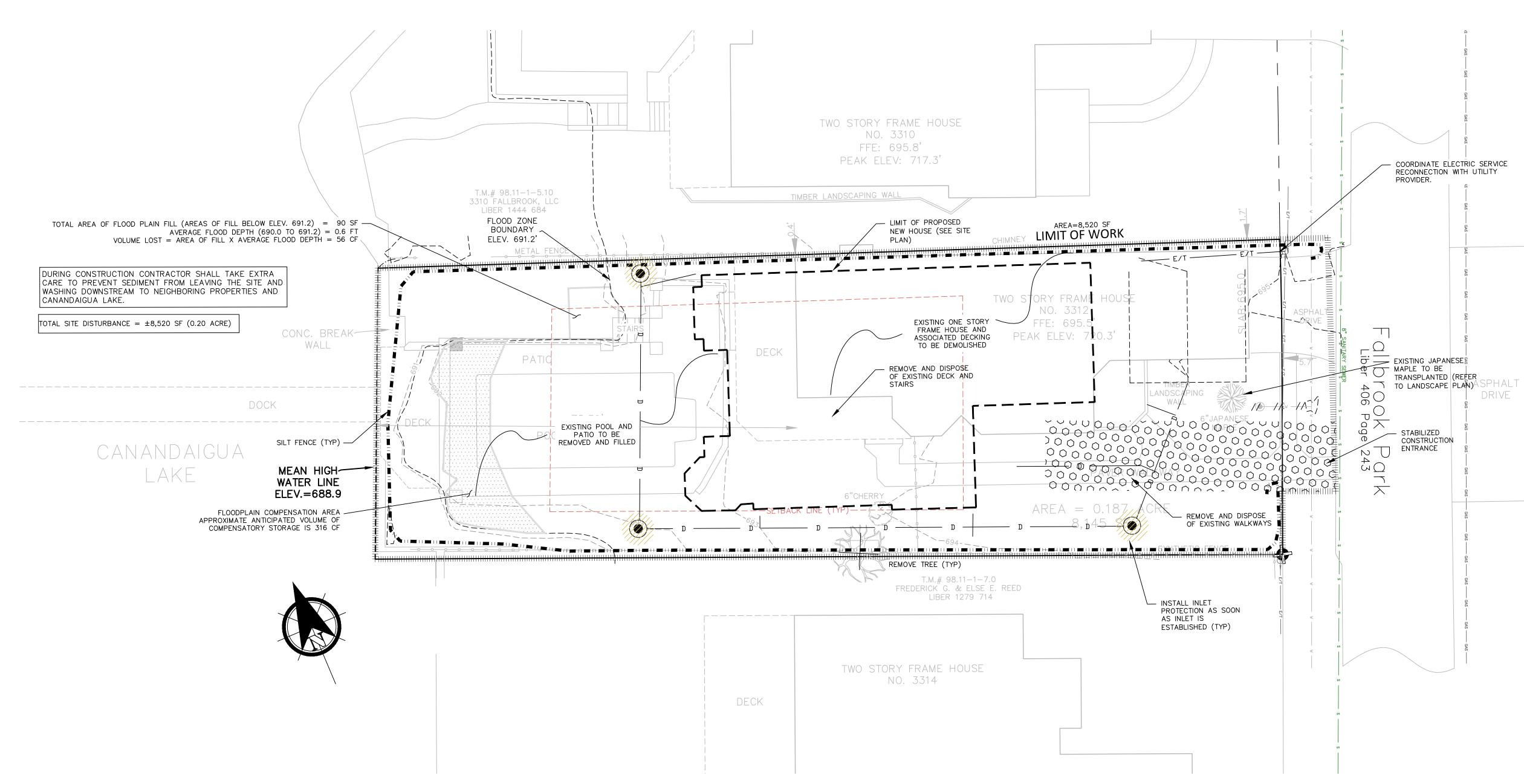
L	BS/ACRE	LBS/1,000 SQ. ACRE
BIRDSFOOT TREFOIL OR COMMON WHITE CLOVER	8 OR 8	0.20 OR 0.20
TALL FESCUE	20	0.45
REDTOP OR RYEGRASS (PERENNIAL)	2 OR 5	0.05 OR 0.10

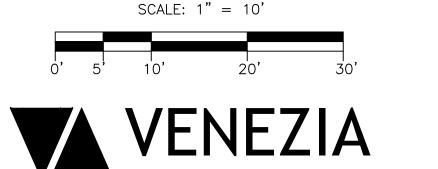
- SEEDING RATE 6 LBS PER 1000 SQUARE FEET MULCH: STRAW OR WOOD FIBER MULCH USED WITH HYDROSEEDING METHOD AT 2 TONS PER ACRE WITH TACKIFIER. • FOR FALL OR EARLY WINTER, SEED WITH CERTIFIED "AROOSTOCK" WINTER RYE
- (CEREAL RYE) AT 100 LBS PER ACRE.

 PERMANENT STABILIZATION FOR STEEP SLOPES GREATER THAN 3:1 SHALL INCLUDE JUTE MESH BLANKET AND CROWN VETCH SEED WITH PERENNIAL
- NO PHOSPHORUS SHALL BE USED UNLESS SOIL TESTING HAS BEEN COMPLETED AND TESTED BY HORTICULTURE TESTING LAB AND THE SOIL TESTS SPECIFICALLY INDICATE A PHOSPHORUS DEFICIENCY THAT IS HARMFUL OR WILL PREVENT NEW LAWNS AND PLANTINGS FROM ESTABLISHING PROPERLY
- IF SOIL TESTS INDICATE A PHOSPHORUS DEFICIENCY THAT WILL IMPACT PLANT AND LAWN ESTABLISHMENT, PHOSPHORUS SHALL BE APPLIED AT THE MINIMUM RECOMMENDED LEVEL PRESCRIBED IN THE SOIL TEST FOLLOWING ALL NYSDEC
- 18. THE CONTRACTOR SHALL LOCATE, MARK, SAFEGUARD, AND PRESERVE ALL SURVEY CONTROL MONUMENTS AND RIGHT-OF-WAY MONUMENTS IN THE AREAS OF CONSTRUCTION. 19. EXISTING UNDERGROUND UTILITIES SHOWN HEREIN WERE PLOTTED FROM FIELD LOCATIONS AND/OR UTILITY COMPANY RECORD PLANS. PRIOR TO ANY CONSTRUCTION THE CONTRACTOR SHALL CALL THE DIG SAFELY NEW YORK UFPO HOTLINE AT 1-800-962-7962 FOR STAKEOUT OF EXISTING UTILITIES. THE CONTRACTOR SHALL DETERMINE EXACT LOCATION AND ELEVATION OF UNDERGROUND UTILITIES BEFORE COMMENCING CONSTRUCTION. CONTRACTOR SHALL MAKE EXPLORATION EXCAVATIONS TO LOCATE EXISTING UNDERGROUND FACILITIES SUFFICIENTLY AHEAD OF CONSTRUCTION TO PERMIT REVISIONS AS REQUIRED TO MEET THE EXISTING CONDITIONS.
- O. THE HOMEBUILDER WILL BE RESPONSIBLE FOR PROVIDING AND MAINTAINING INDIVIDUAL LOT EROSION AND SEDIMENT CONTROL MEASURES DURING HOUSE CONSTRUCTION. MEASURES TO BE MAINTAINED UNTIL FINAL LOT LAWN GRADING AND SITE IS FULLY STABILIZED AND INSPECTED BY THE TOWN OF CANANDAIGUA.
- . ANY ADDITIONAL OR EROSION OR SEDIMENT CONTROL MEASURES DEEMED NECESSARY BY THE TOWN OF CANANDAIGUA OR A REPRESENTATIVE THEREOF SHALL BE PROVIDED BY THE OWNER AND INSTALLED BY THE CONTRACTOR.
- 22. SEDIMENT CONTROL MEASURES ARE TO BE ESTABLISHED PRIOR TO COMMENCING EARTHWORK. SEDIMENT CONTROL MEASURES ARE TO BE MAINTAINED BY THE CONTRACTOR UNTIL UPSTREAM GROUND COVER HAS BEEN ESTABLISHED AND REMOVAL IS APPROVED BY THE TOWN OF CANANDAIGUA.
- 23. THE CONTRACTOR IS RESPONSIBLE FOR MAINTAINING, REPLACING, AND SUBSEQUENTLY REMOVING TEMPORARY EROSION AND SEDIMENT CONTROL DEVICES. 4. THE CONTRACTOR SHALL BE RESPONSIBLE FOR CLEANING ADJOINING PROPERTIES,
- ROADWAYS, DRAINAGE WAYS, AND SINKS OF SILT ACCUMULATION AS NEEDED AND AS DETERMINED/REQUESTED BY THE TOWN OF CANANDAIGUA.
- 25. ANY FINAL GRADE DEVIATIONS OF HOUSE PAD ELEVATIONS MORE THAN 12 INCHES SHALL BE APPROVED BY THE PLANNING BOARD.


SITE PREPARATION & EARTHWORK SEQUENCE

- 1. SILT FENCING, EROSION CONTROL MEASURES AND LIMITS OF WORK BOUNDARIES ARE TO BE PLACED PER PLAN. INSTALL CONSTRUCTION ENTRANCE. ESTABLISH STAGING AREAS AND SOIL STOCKPILE AREAS. [JUNE 2020]
- A STORMWATER POLLUTION PREVENTION PLAN (SWPPP) IS REQUIRED TO CONFORM WITH THE 2. REMOVE EXISTING HOUSE AND ASSOCIATE PATIOS. REMOVE POOL. POOL AREA MAY TEMPORARILY BE USED AS A CONSTRUCTION RUNOFF SEDIMENT TRAP AS NECESSARY. INSTALL DOWNSTREAM LEVEL SPREADER AT SEDIMENT TRAP IF INSTALLED. CAP EXISTING UTILITIES FOR RE-USE AS REQUIRED.
- ALL SWPPP'S ARE REQUIRED TO BE REVIEWED AND APPROVED BY THE TOWN CEO AND TOWN 3. ESTABLISH PROPOSED DRIVEWAY AREA AND HOUSE BUILDING PAD PER SITE PLAN. INSTALL NEW UTILITY SERVICE CONNECTIONS. INSTALL TEMPORARY SEDIMENT BASIN. 4. INSTALL FOUNDATION/BASEMENT, GRADE, STABILIZE DRIVEWAY.
 - BEGIN HOUSE FRAMING.
 - 6. REMOVE EROSION CONTROLS AND CEASE MONITORING ONLY AFTER APPROVAL HAS BEEN GRANTED BY THE TOWN OF CANANDAIGUA AND/OR THEIR PROJECT REPRESENTATIVE. [JUNE 2021]
 - ACTUAL ON-SITE CONDITIONS MAY PRECIPITATE A NEED TO REVISE THE PROJECTED SEQUENCING LISTED ABOVE.





PER SECTION 7209 OF ARTICLE 145 OF THE NEW YORK STATE EDUCATION LAW IT IS A VIOLATION FOR ANY PERSON TO ALTER ANY DOCUMENT THAT BEARS THE SEAL OF A PROFESSIONAL ENGINEER, UNLESS THE PERSON IS ACTING UNDER THE DIRECTION OF A LICENSED PROFESSIONAL ENGINEER. IF A DOCUMENT BEARING THE SEAL OF AN ENGINEER IS ALTERED, THE ALTERING ENGINEER SHALL AFFIX TO THE DOCUMENT THEIR SEAL AND THE NOTATION "ALTERED BY" FOLLOWED BY THEIR SIGNATURE AND THE DATE OF SUCH ALTERATION, AND A SPECIFIC DESCRIPTION OF THE ALTERATION.



YS Professional Engineer

I	Revisions			NYS Land Surv
NO.	Date	Description	Ву	
1	4/17/2020	PRC COMMENT	EVJ	
2	6/3/2020	OWNER REVISION	EVJ	

Drawing Title: SITE DEMOLITION AND EROSION CONTROL

County of Ontario

RICHARD QUEHL & KELLI VESTAL 3312 Fallbrook Park

NO BUILDING PERMIT MAY BE ISSUED UNTIL FINAL SITE PLAN

APPROVAL HAS BEEN GRANTED AND THE FINAL SITE PLAN

Town of Canandaigua

SIGNED BY THE PLANNING BOARD CHAIRPERSON.

Date: 04/08/2020 Sheet: **_-**_

DATE

DATE

DATE

ONE STAGE SITE PLAN APPROVAL

TOWN HIGHWAY & WATER SUPERINTENDENT

File# 20047

Scale: 1'' = 10'

T.m. # 98.11-1-6.00

PLANNING BOARD CHAIRPERSON

TOWN ENGINEER

— Canandaigua New York, 14424

— www.veneziasurvey.com **————** (585)396-3267**———** Fax. No. (585) 396-0131 **———**

SILT FENCE

-900 - EXIST, CONTOUR

CENTERLINE

SEWER MANHOLE

WATER VALVE

Site Plan Prepared For:

HYDRANT

DRAIN MANHOLI

CB CATCH BASIN

-900 - PROP CONTOUR

------ PROPERTY LINE

LP 🌣 LIGHT POLE

- W - PROP WATER

- S - PROP SEWER

— D — PROP DRAIN

- E - PROP ELECT

- T - PROP TEL

─GAS─ PROP GAS

900.3 X SPOT GRADE

CHECK DAM

NYS Land Surveyor

PROPOSED

EROSION MA

LEGEND

State of New York E-mail rocco@veneziasurvey.com

– 5120 Laura Lane **–––**

SANITARY LATERAL NOTES:

- ALL SANITARY SEWER CONSTRUCTION AND/OR IMPROVEMENTS SHALL BE IN ACCORDANCE WITH THE MOST RECENT STANDARDS AND SPECIFICATIONS OF THE CANANDAIGUA LAKE COUNTY SEWER DISTRICT, N.Y.S. DEPARTMENT OF ENVIRONMENTAL CONSERVATION, N.Y.S. DEPARTMENT OF HEALTH, THE LATEST EDITION OF RECOMMENDED STANDARDS FOR WASTEWATER FACILITIES AND ANY OTHER AGENCIES HAVING JURISDICTION.
- CANANDAIGUA LAKE COUNTY SEWER DISTRICT.
- . DISTRICT PERSONNEL SHALL BE NOTIFIED A MINIMUM OF 48 HOURS PRIOR TO BEGINNING ANY SANITARY SEWER-RELATED WORK.
- THE CONTRACTOR SHALL LOCATE, MARK AND PRESERVE ANY RIGHT OF WAY MONUMENTS OR SURVEY CONTROL IN THE AREA OF CONSTRUCTION.
- UTILITY LOCATIONS SHOWN ARE APPROXIMATE ONLY. THE CONTRACTOR SHALL DETERMINE THE EXACT LOCATION OF 16. PRIOR TO DEMOLISHING AN EXISTING BUILDING, THE CONTRACTOR SHALL EXCAVATE, DISCONNECT AND ABANDON THE LATERAL FROM THE BUILDING TO THE POINT OF UTILITIES, EXCAVATING TO EXPOSE THE UTILITY, IF NECESSARY IN THE AREA OF CONSTRUCTION, BEFORE COMMENCING CONSTRUCTION. CONTACT U.F.P.O AT 1-800-962-7962 AT LEAST 72 HOURS PRIOR TO
- LATERALS SHALL BE A MIN. 4" DIA. SDR-21 WITH ELASTOMERIC JOINTS; FOR COMMERCIAL ESTABLISHMENTS, LATERALS ARE TO BE 6" DIA. SDR-21. MINIMUM DEPTH OF BURIAL IS FOUR FEET. CLEANOUTS SHALL BE INSTALLED WITHIN 30 INCHES OF THE OUTSIDE FACE OF BUILDINGS, AT ALL CHANGES IN HORIZONTAL ALIGNMENT, AT THE RIGHT OF WAY OR EASEMENT LINE, AND AT SPACING NOT TO EXCEED 90 FEET.
- EXISTING OR PROPOSED WATER MAIN (AS MEASURED FROM THE OUTSIDE OF THE SEWER TO THE OUTSIDE OF THE WATER MAIN). IN CASES WHERE THE SANITARY SEWER CROSSES A WATER MAIN, THE MINIMUM VERTICAL SEPARATION SHALL BE 18" (MEASURED OUT-TO-OUT). THE CROSSING SHALL BE ARRANGED SO THAT THE SEWER JOINTS WILL BE EQUIDISTANT AND AS FAR AS POSSIBLE FROM THE WATER MAIN JOINTS.
- THE CONTRACTOR SHALL PROVIDE THE DISTRICT WITH SHOP DRAWINGS AND MATERIAL SPECIFICATIONS THAT HAVE BEEN PRE-APPROVED BY THE DESIGN ENGINEER BEFORE A PERMIT WILL BE ISSUED.

ACCEPTABLE TO THE DEVELOPER'S ENGINEER AND THE DISTRICT.

-). THE CONTRACTOR IS RESPONSIBLE FOR COMPLIANCE WITH OSHA REQUIREMENTS IN ALL ASPECTS OF CONSTRUCTION. IO. THE CONTRACTOR SHALL BE RESPONSIBLE FOR MAINTAINING SANITARY FLOWS AT ALL TIMES BY METHODS
- I. FLOOR DRAINS IN THE BASEMENT OR GARAGE ARE TO BE CONNECTED TO THE SANITARY SEWER. FLOOR DRAINS DO NOT INCLUDE FOUNDATION OR FOOTER DRAINS INSTALLED TO INTERCEPT UNCONTAMINATED GROUND WATER. ALL DISCHARGES TO THE SANITARY SEWER MUST COMPLY WITH EFFLUENT LIMITS OF THE ONTARIO COUNTY SEWER USE LAW. FOUNDATION AND FOOTER DRAINS SHALL BE CONSTRUCTED IN A MANNER THAT WILL PROHIBIT GROUNDWATER FROM DRAINING INTO THE SANITARY SEWER PIPE CRADLE.

- 12. LATERAL CONNECTIONS REQUIRING OPENINGS IN ASBESTOS CEMENT PIPE WILL BE DESIGNED, INSPECTED AND CERTIFIED BY THE DESIGN ENGINEER OR REPRESENTATIVE
- 13. ANY EXCAVATION NOT BACKFILLED BY THE END OF THE WORKDAY SHALL BE FENCED, BARRICADED AND LIGHTED FOR SAFETY AND PROTECTION OF THE PUBLIC. NO SANITARY SEWER-RELATED WORK MAY BE PERFORMED WITHOUT FIRST OBTAINING A WRITTEN PERMIT FORM THE 14. THE CONTRACTOR SHALL BE RESPONSIBLE FOR THE REMOVAL OF EXISTING SANITARY MAINS, STRUCTURES AND APPURTENANCES, IF ANY, NEEDED TO COMPLETE THE
 - RENOVATION PROJECTS ONLY
 - 15. EXISTING LATERALS TO BE DISCONNECTED MUST BE PERMANENTLY PLUGGED OR CAPPED AT THE EASEMENT OR RIGHT OF WAY LINE UNDER THE DIRECTION OF THE CANANDAIGUA LAKE COUNTY SEWER DISTRICT SUPERVISOR. THE CONTRACTOR IS REQUIRED TO OBTAIN A PERMIT PRIOR TO PERFORMING THE WORK. THE LOCATION OF THE PLUG OR CAP SHALL BE RECORDED FOR AS-BUILT DRAWING PURPOSES.
 - OF THE EXISTING SANITARY LATERAL UNTIL IT IS TESTED AND TELEVISED. 17. IN ORDER TO DETERMINE WHETHER AN EXISTING SANITARY LATERAL IS ACCEPTABLE FOR CONNECTION TO A NEW BUILDING, THE LATERAL SHALL BE TELEVISED IN THE PRESENCE OF DISTRICT PERSONNEL AT THE OWNER'S EXPENSE.

DISCONNECTION (APPROXIMATELY 30' FROM THE EXISTING BUILDING) PER DISTRICT STANDARDS. A TEMPORARY PLUG SHALL BE INSTALLED IN THE REMAINING PORTION

- 18. IF AN EXISTING LATERAL IS FOUND TO BE ACCEPTABLE AND MEET THE MINIMUM DISTRICT REQUIREMENTS, IT SHALL BE TEMPORARILY RE-PLUGGED AND BACKFILLED WITH A WITNESS STAKE IN PLACE, UNTIL CONNECTION TO THE NEW BUILDING CAN TAKE PLACE.
- SANITARY SEWER MAINS AND LATERALS SHALL BE LOCATED A MINIMUM HORIZONTAL DISTANCE OF 10' FROM ANY 19. IF A NEW SANITARY LATERAL IS REQUIRED, THE EXISTING LATERAL MUST BE EXCAVATED, REMOVED, AND CAPPED AT THE EASEMENT RIGHT OF WAY LINE IN ACCORDANCE WITH DISTRICT REQUIREMENTS.

20. IF A NEW SANITARY SEWER LATERAL IS REQUIRED, THE CONNECTION TO THE EXISTING SANITARY MAIN SHALL BE MADE PER DISTRICT STANDARDS.

IF CURRENT SANITARY SEWER LATERAL IS 4" SDR 35 PVC AND THE LATERAL IS FOUND TO BE IN A CONDITION ACCEPTABLE FOR RE-USE. THE SAME MATERIAL MAY BE USED FOR THE NEW SECTION OF SANITARY LATERAL TO THE HOUSE. IF A COMPLETELY NEW LATERAL IS REQUIRED, THE NEW LATERAL SHALL BE 4" SDR 21 PVC IN ITS

WATER SYSTEM NOTES

1. WATERMAINS AND APPURTENANCES SHALL BE CONSTRUCTED IN COMPLIANCE WITH THE MOST RECENT STANDARDS AND SPECIFICATIONS OF THE TOWN OF CANANDAIGUA AND NEW YORK STATE DEPARTMENT OF HEALTH.

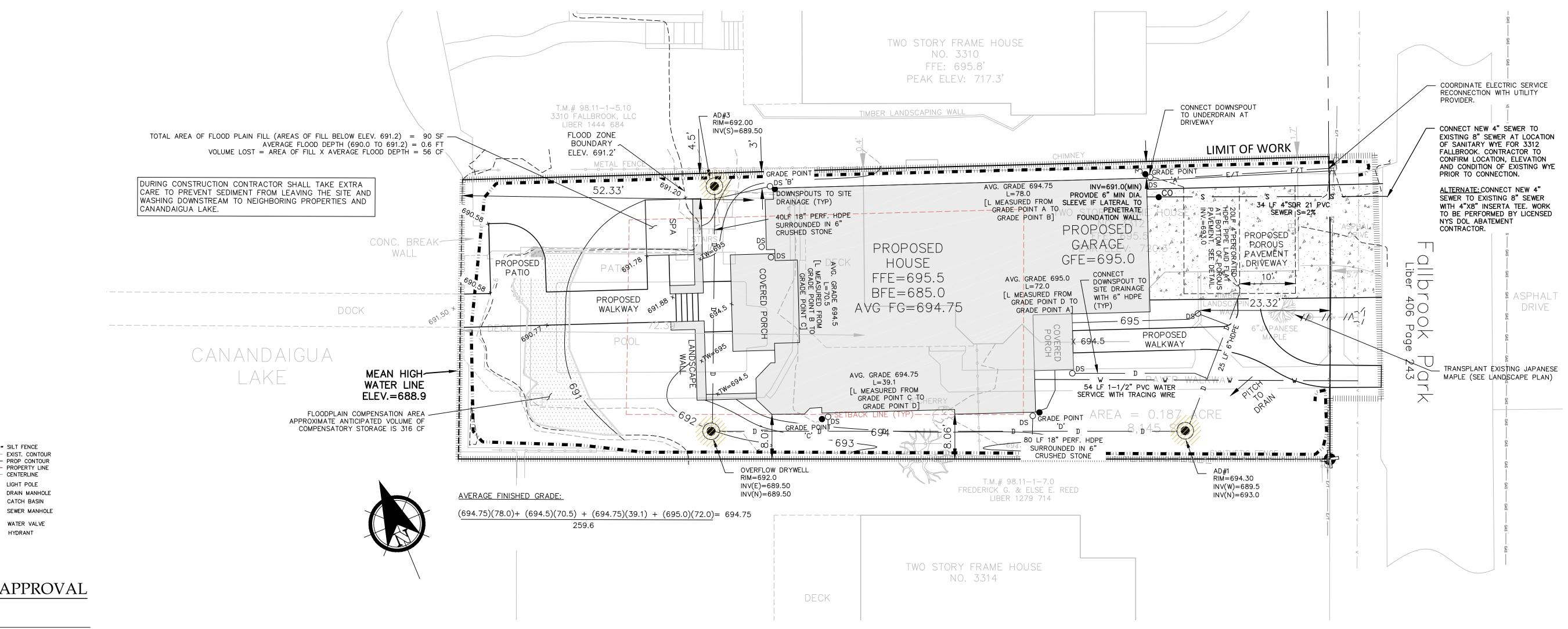
2. PROVIDE 10' MINIMUM SEPARATION BETWEEN THE WATERMAIN AND SEWER MAINS. VERTICAL SEPARATION BETWEEN WATERMAINS SHALL BE MAINTAINED IN ACCORDANCE WITH THE WATERMAIN/SEWER CROSSING DETAIL. WHERE A WATERMAIN CROSSES UNDER A SEWER, ADEQUATE STRUCTURAL SUPPORT (COMPACT SELECT FILL) SHALL BE PROVIDED FOR THE SEWERS TO PREVENT EXCESSIVE DEFLECTION OF JOINTS AND SETTLING AND POSSIBLY BREAKING THE WATERMAINS.

3. WATERMAIN SHALL BE PVC PIPE, AWWA C-900 AND SHALL HAVE A MINIMUM OF 5-FEET OF COVER FROM FINISHED GRADE.

4. THE WATERMAIN SHALL BE FLUSHED PRIOR TO TESTING AND DISINFECTION WITH A MINIMUM FLUSHING VELOCITY OF 2.5 FEET PER SECOND.

5. THE WATERMAIN, INCLUDING FITTINGS AND VALVES, SHALL COMPLY WITH AWWA C-600 SECTION 2 SPECIFICATIONS AND SHALL BE PRESSURE AND LEAKAGE TESTED IN ACCORDANCE WITH AWWA C605 SECTION AND THE LATEST SPECIFICATIONS OF THE NYSDOH.

6. DISINFECTION SHALL BE ACCOMPLISHED AFTER THE PIPE HAS PASSED THE HYDROSTATIC TESTS AND SHALL BE IN CONFORMANCE WITH AWWA C-651, LATEST REVISION, BY USING THE CONTINUOUS FEED METHOD. FOLLOWING FLUSHING, SAMPLES OF THE WATER SHALL BE COLLECTED FROM THE MAIN. FIRE HYDRANTS ARE NOT ACCEPTABLE SAMPLING POINTS. WATER SAMPLE COLLECTION SHALL BE THE RESPONSIBILITY OF THE CONTRACTOR AND ANALYSIS OF THE SAMPLES SHALL BE PERFORMED BY A NYS DEPARTMENT OF HEALTH APPROVED LABORATORY. THE WATERMAIN SHALL NOT BE PLACED IN SERVICE UNTIL A "COMPLETED WORKS APPROVAL" CERTIFICATE HAS BEEN ISSUED BY THE NYS DEPT



NYS Land Surveyor

Site Plan Prepared For:

ONE STAGE SITE PLAN APPROVAL

--- W ---- PROP WATER

— S — PROP SEWER

- D - PROP DRAIN

— F — PROP FLECT — T — PROP TEL

─GAS── PROP GAS

900.3 X SPOT GRADE

CHECK DAM


PROPOSED

POROUS DRIVEWAY

EROSION MAT

LEGEND

PLANNING BOARD CHAIRPERSON	DATE
TOWN HIGHWAY & WATER SUPERINTENDENT	DATE
TOWN ENGINEER	DATE
SCALE: 1" = 10'	



PER SECTION 7209 OF ARTICLE 145 OF THE NEW YORK STATE EDUCATION LAW IT IS A VIOLATION FOR ANY PERSON TO ALTER ANY DOCUMENT THAT BEARS THE SEAL OF A PROFESSIONAL ENGINEER, UNLESS THE PERSON TO ALTER ANY DOCUMENT THAT BEARS THE SEAL OF A PROFESSIONAL ENGINEER, UNLESS THE PERSON TO ALTER ANY DOCUMENT THAT BEARS THE SEAL OF A PROFESSIONAL ENGINEER, UNLESS THE PERSON TO ALTER ANY DOCUMENT THAT BEARS THE SEAL OF A PROFESSIONAL ENGINEER, UNLESS THE PERSON TO ALTER ANY DOCUMENT THAT BEARS THE SEAL OF A PROFESSIONAL ENGINEER, UNLESS THE PERSON TO ALTER ANY DOCUMENT THAT BEARS THE SEAL OF A PROFESSIONAL ENGINEER, UNLESS THE PERSON TO ALTER ANY DOCUMENT THAT BEARS THE SEAL OF A PROFESSIONAL ENGINEER, UNLESS THE PERSON TO ALTER AND IS ACTING UNDER THE DIRECTION OF A LICENSED PROFESSIONAL ENGINEER. IF A DOCUMENT BEARING THE SEAL OF AN ENGINEER IS ALTERED, THE ALTERING ENGINEER SHALL AFFIX TO THE DOCUMENT THEIR SEAL AND THE NOTATION "ALTERED BY" FOLLOWED BY THEIR SIGNATURE AND THE DATE OF SUCH ALTERATION, AND A SPECIFIC DESCRIPTION OF THE ALTERATION.

NO BUILDING PERMIT MAY BE ISSUED UNTIL FINAL SITE PLAN APPROVAL HAS BEEN GRANTED AND THE FINAL SITE PLAN SIGNED BY THE PLANNING BOARD CHAIRPERSON.

	NYS Professional Engineer
NC	OFMA
ND	TE OF NEW
	S BUN VENEZIA VOL R
	李 通 有 京 天
	0 5 1 1 NAS
	12 / L
	S S S S S S S S S S S S S S S S S S S
	086764
	PESSIONAL

NO.	Date	Description	Ву
1	4/17/2020	PRC COMMENT	EVJ
2	6/3/2020	OWNER REVISION	EVJ

Revisions

Drawing Title: SITE GRADING AND UTILITY PLAN

RICHARD QUEHL & KELLI VESTAL

3312 Fallbrook Park Town of Canandaigua County of Ontario State of New York

E-mail rocco@veneziasurvey.com

File# 20047

Sheet:

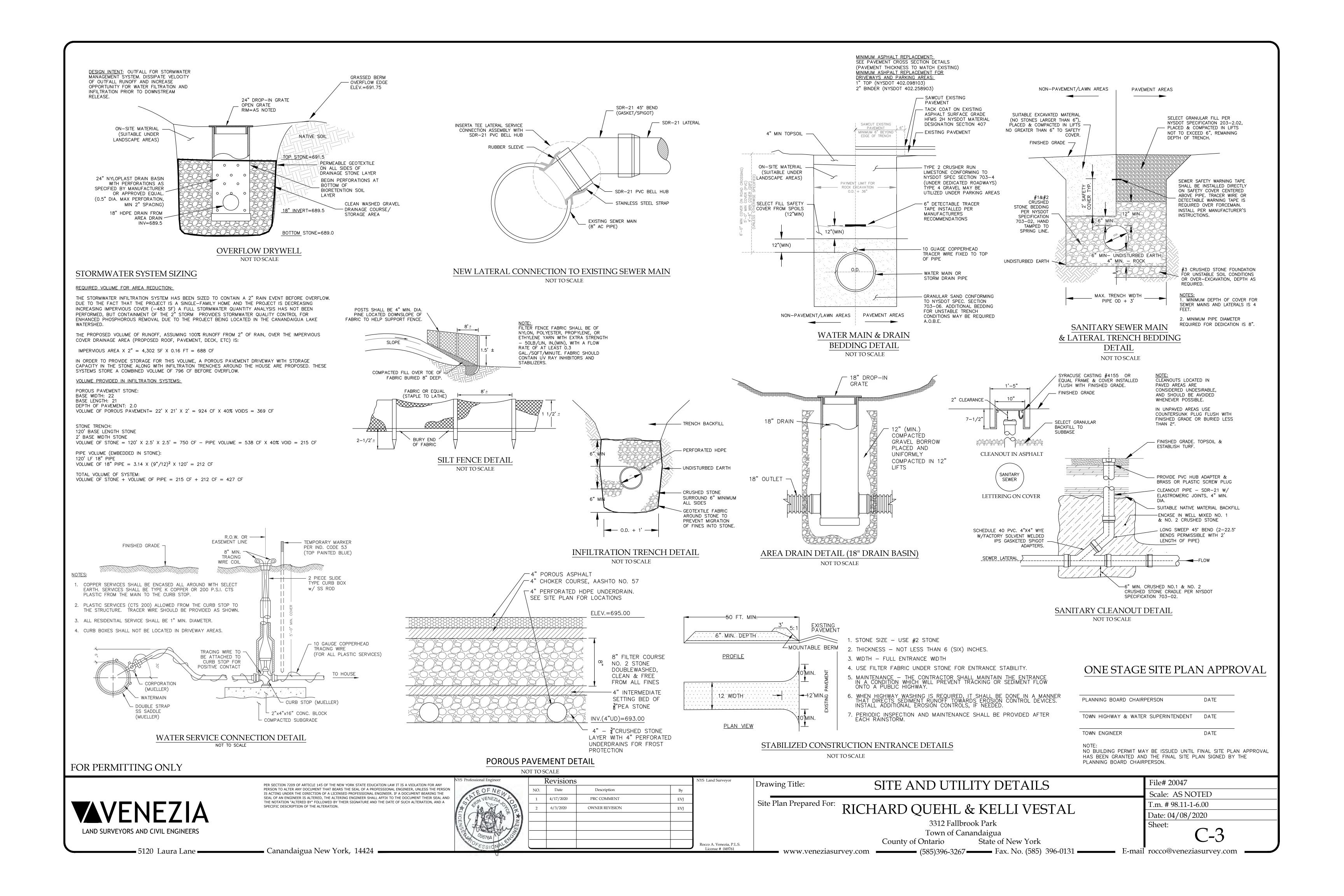
Scale: 1'' = 10'

T.m. # 98.11-1-6.00

Date: 04/08/2020

🗕 Canandaigua New York, 14424 🔻

— www.veneziasurvey.com **————** (585)396-3267**———** Fax. No. (585) 396-0131 **———**



LEGEND

-0- Utility pole

	PROPERTY BOUNDARY
	PROPOSED FENCE
	TREE DRIP LINE
—— E/T —	$\frac{E/T}{R.O.W. line}$
	Property line

♣ Iron pin or pipe found △ P.K. nail found P.K. nail set 🔉 Iron pin set Concrete Monument Drill hole

Benchmark

SHRUB / PERENNIAL

GROUNDCOVER

POROUS PAVER DRIVEWAY. MATERIAL AS SELECTED BY OWNER

PAVER WALKWAY, MATERIAL AS SELECTED BY OWNER

LAWN, SEE NOTE 12

KEY BOTANICAL NAME

CK Cornus kousa

PRELIMINARY PLANT SCHEDULE

		EVERGREEN TREE				
KEY	BOTANICAL NAME	COMMONNAME	MATURE HT.	MATURE SPRD.	COND.	NOTES
TG	Thuja 'Green Giant'	Green Giant Arborvitae	40-50'	6-8'	B&B	8' Ht
		DECIDUOUS SHRUBS				
KEY	BOTANICAL NAME	COMMON NAME	MATURE HT.	MATURE SPRD.	COND.	NOTES
AM	Aronia melanocarpa 'Ground Hog'	Chokeberry	14"	2-3'	No 2 Cont.	
CA	Clethra alnifolia 'Hummingbird'	Sweet peperbush	2-4'	3-5'	No 3 Cont.	
DC	Diervilla 'Copper'	Dwarf Northern Bush Honeysucle	2-3'	2-3'	No 3 Cont.	
HA	Hydrangea anomala subsp. Petiolaris	Climbing Hydrangea	1.5-2'	5-6'	No 3 Cont.	
ΗP	Hydrangea paniculata 'Bobo'	Bobo Panicle Hydrangea	2.5-3'	3-4'	No 3 cont.	
ы	Philadelphus 'Innocence'	Mockorange	6-8'	6-8'	3 Gal. Cont.	
RR	Rosa x'Radtkopink'	Pink Double Knock out Rose	3-4'	3-4'	No 5 Cont.	
SJ	Spiraea japonica 'Double Play Blue Kazoo'	Double Play Series Spiraea	2-3'	2-3'	No 2 Cont.	
SP	Syringa patula 'Miss Kim'	Dwarf Lilac	3-5'	3-5'	No 3 Cont.	
SR	Sambucus racemosa LEMONY LACE P.W	Lemony Lace cutleaf Elderberry	3-5'	3-5'	No 3 Cont.	
WF	Weigela florida 'spilled wine'	Spilled Wine Wiegela	2-3'	2.5-3'	No 3 Cont.	
		PERENNIALS AND GROUNDCOVERS				
KEY	BOTANICAL NAME	COMMON NAME	MATURE HT.	MATURE SPRD.	COND.	NOTES
AMO	Alchemilla mollis	Lady's Mantle	1-1.5'	1.5-2.5'	No 1 Cont.	
EΡ	Euphorbia polychroma	Cushion Spurge	12-18"	12-18"	1 Gal.	
GR	Geranium x 'Rozanne'	Rozanne Cranesbill	12-18"	12-24"	No 2 Cont.	
HS	Hosta spp.	Hosta	1.5-2'	1.5-2'	No 1 Cont.	
NF	Nepeta × faassenii 'Kit Cat'	Catmint Kit Kat	1-1.5'	1-2'	No 1 Cont.	
NIENAZ	Nepeta x faassenii 'Walker's Low'	Walker's Low Catmint	2-3'	2-3'	No 2 Cont.	

MATURE HT. MATURE SPRD. COND.

15-30'

B&B, multistem

7' ht. min

DECIDUOUS TREES

COMMON NAME

Kousa Dogwood

EXISTING TREES — TO BE REMOVED 10//ber 406 INSTALL 6' FENCE PANEL AT -LOCATION OF TREE REMOVAL, MATCH EXISTING , TYP. ALL DISTURBED AREAS SHALL RECEIVE 4" TOPSOIL AND SEED SCHEDULE (SEE NOTE 12), TYP. TRANSPLANT EXISTING CA JAPANESE MAPLE

GENERAL NOTES

NOTE: PLANTING PLAN SHALL BE REVIEWED PRIOR TO

OF CONSTRUCTION.

CONSTRUCTION TO CONFIRM PLANT AVAILABILITY AT TIME

- 1. EXISTING CONDITIONS INFORMATION IS TAKEN FROM THE PROPERTY SURVEY PREPARED BY VENEZIA & ASSOCIATES, EXISTING CONDITIONS PLAT PREPARED FOR 3312 FALLBROOK PARK, TOWN OF CANANDAIGUA DATED MARCH 17, 2020.
- 2. CONTOURS DERIVED FROM NAVD88 DATUM
- 3. SURVEY REFERENCE GPS

PLANTING NOTES

- 1. CONTRACTOR SHALL VERIFY ACTUAL GRADE ELEVATIONS, SERVICE AND UTILITY LOCATIONS, AND DIMENSIONS OF PLANTINGS AND CONSTRUCTION CONTIGUOUS WITH NEW PLANTINGS BY FIELD MEASUREMENTS BEFORE PROCEEDING WITH PLANTING WORK.
- 2. ALL PLANTING BEDS SHALL BE PREPARED TO A DEPTH OF 18" AS
- 2.1. 12" DEPTH SHALL BE A PLANTING MEDIUM CONSISTING OF A MIX OF THREE PARTS EXISTING TOPSOIL AND ONE PART APPROVED ORGANIC COMPOST. THE PLANTING SOIL MIX SHALL HAVE A PH RANGE OF 5.0 TO 7.0.
- 2.2. THE SUBSOIL SHALL BE SCARIFIED TO A DEPTH OF 6" BENEATH PLANTING MEDIUM.PLANT TREES, SHRUBS, AND OTHER PLANTS AFTER FINISH GRADES ARE ESTABLISHED AND BEFORE PLANTING
- 3. TOPSOIL AND ORGANIC MATERIAL SOURCES MUST BE APPROVED BY THE OWNER'S REPRESENTATIVE.
- 4. NO PHOSPHORUS SHALL BE USED AT PLANTING TIME UNLESS SOIL TESTING HAS BEEN COMPLETED AND TESTED BY A HORTICULTURAL TESTING LAB AND THE SOIL TESTS SPECIFICALLY INDICATE A PHOSPHOROUS DEFICIENCY THAT IS HARMFUL, OR WILL PREVENT NEW LAWNS AND PLANTINGS FROM ESTABLISHING PROPERLY.
- 5. IF SOIL TESTS INDICATE A PHOSPHOROUS DEFICIENCY THAT WILL IMPACT PLANT AND LAWN ESTABLISHMENT, PHOSPHOROUS SHALL BE APPLIED AT THE MINIMUM RECOMMENDED LEVEL PRESCRIBED IN THE SOIL TEST FOLLOWING ALL NYS DEC REGULATIONS.
- 6. CONTRACTOR SHALL LAYOUT INDIVIDUAL TREE AND SHRUB LOCATIONS AND PLANTING AREAS . PLANT LOCATIONS MAY BE MODIFIED BASED ON ACTUAL SITE CONDITIONS AT THE TIME OF CONSTRUCTION AND MUST BE APPROVED BY THE OWNER'S REPRESENTATIVE BEFORE EXCAVATING OR PLANTING. CONTRACTOR SHALL ADJUST THE PLANT LOCATIONS IF DEEMED NECESSARY BY THE OWNER'S REPRESENTATIVE.
- 7. ALL PLANTS MUST MEET OR EXCEED THE STANDARDS OUTLINED IN THE CURRENT EDITION OF ANSI Z260.1, THE AMERICAN STANDARD FOR NURSERY STOCK.
- 8. ALL PLANTS MUST BE APPROVED BY THE OWNER'S REPRESENTATIVE PRIOR TO DELIVERY TO THE SITE.
- 9. PROTECT PLANTS FROM DAMAGE DUE TO TRANSPORTATION, LANDSCAPE OPERATIONS AND OPERATIONS OF OTHER CONTRACTORS AND TRADES. MAINTAIN PROTECTION DURING INSTALLATION PERIODS. TREAT, REPAIR, OR REPLACE DAMAGED PLANTINGS.
- 10. ALL PLANTING BEDS SHALL RECEIVE 3" OF DOUBLE GROUND SHREDDED HARDWOOD BARK MULCH.
- 11. ALL PLANTS SHALL BE GUARANTEED FOR A PERIOD OF ONE YEAR FROM THE DATE OF ACCEPTANCE BY THE OWNER.
- 12. ALL EXISTING LAWN AREAS DISTURBED BY THIS CONSTRUCTION PROJECT SHALL RECEIVE 4" TOPSOIL MINIMUM AND SHALL BE FINE

GRADED AND SEEDED WITH PREFERRED SEED'S "TRIO SUPREME MIX" OR APPROVED EQUAL AT A MINIMUM RATE OF 5 LBS / 1000 SF.

13. SEEDING TO BE DONE AT COMPLETION OF SITE GRADING. SEEDING

HEALTHY GRASS THAT IS FREE OF WEEDS.

Sue Steele Landscape Architecture

9 Summit Street, Fairport, New York 14450 (585) 747-9996

IT IS VIOLATION OF THE LAW (NEW YORK STATE EDUCATION LAW TITLE 8, ARTICLE 148 AND SUBPART 79-1 OF THE REGULATIONS OF THE COMMISSIONER OF EDUCATION) FOR ANY PERSON, UNLESS ACTING UNDER THE DIRECTION OF A LICENSED LANDSCAPE ARCHITECT TO ALTER ANY ITEM ON A PLAN, SPECIFICATION, OR REPORT TO WHICH THE SEAL OF THE LANDSCAPE ARCHITECT HAS BEEN APPLIED. IF AN ITEM BEARING THE SEAL OF THE LANDSCAPE ARCHITECT IS ALTERED, THE ALTERING LANDSCAPE ARCHITECT SHALL AFFIX TO THIS ITEM THE SEAL AND THE NOTATION 'ALTERED BY' FOLLOWING BY HIS SIGNATURE AND THE DATE OF SUCH ALTERATION, AND A SPECIFIC DESCRIPTION OF THE ALTERATION.

Quehl-Vestal Residence

3312 Fallbrook Park Canandaigua, New York

Issue Date **April 8**, 2020

01 6/3/2020 Revised for ZBA

NOT FOR CONSTRUCTION

Date

MUNICIPAL **REVIEW PLANS** LANDSCAPE PLAN

L-01

SCALE 1" = 10'

Planning Board Chairperson